Page 1 of 6 Issue Date: October 19, 2016 Effective Date: March 6, 2017 Case No.: 16-08-0727P LOMR-APP

Follows Conditional Case No.: 05-08-0331R



Federal Emergency Management Agency

Washington, D.C. 20472

LETTER OF MAP REVISION DETERMINATION DOCUMENT

	COMMUNITY AND REVISION INFORMATION		PROJECT DESCRIPTION	BASIS OF REQUEST	
City of Grand Junction Mesa County Colorado COMMUNITY		CHANNELIZATION DETENTION BASIN	HYDRAULIC ANALYSIS HYDROLOGIC ANALYSIS UPDATED TOPOGRAPHIC DATA		
	COMMUNITY NO.: 080117				
IDENTIFIER	Leach Creek Detention Basin		APPROXIMATE LATITUDE & LONGITU SOURCE: USGS QUADRANGLE	IDE: 39.106, -108.604 DATUM: NAD 83	
ANNOTATED MAPPING ENCLOSURES		ANNOTATED STUDY ENCLOSURES			
TYPE: FIRM* TYPE: FIRM* TYPE: FIRM* TYPE: FIRM* TYPE: FIRM*	NO.: 08077C0468G NO.: 08077C0801G NO.: 08077C0802G NO.: 08077C0803G	DATE: October 16, 2012 DATE: October 16, 2012	PROFILES: 54P, 55P, 56P, 57P, 57P(a), 79P SUMMARY OF DISCHARGES TABLE: 3		

Enclosures reflect changes to flooding sources affected by this revision.

FLOODING SOURCES & REVISED REACHES

See Page 2 for Additional Flooding Sources

Leach Creek - From just downstream of Riverside Parkway to just downstream of the Government Highline Canal.

SUMMARY OF REVISIONS					
Flooding Source	Effective Flooding	Revised Flooding	Increases	Decreases	
Leach Creek	BFEs*	BFEs	YES	YES	
	Zone AE	Zone AE	YES	YES	
	Zone A	Zone A	NONE	YES	
	Zone AO	Zone AO	NONE	YES	
	Zone X (shaded)	Zone X (shaded)	YES	YES	
* BFEs - Base Flood Elevations					

DETERMINATION

This document provides the determination from the Department of Homeland Sectrostal Emergency Management Agency (FEMA) regarding a request for a Letter of Map Revision (LOMR) for the area described above. Using the information submitted, we have determined that a revision to the flood hazards depicted in the Flood Insurance Study (FIS) report and/or National Flood Insurance Program (NFIP) map is warranted. This document revises the effective NFIP map, as indicated in the attached documentation. Please use the enclosed annotated map panels revised by this LOMR for floodplain management purposes and for all flood insurance policies and renewals in your community.

This determination is based on the flood data presently available. The enclosed documents provide additional information regarding this determination. If you have any questions about this document, please contact the FEMA Map Information eXchange toll free at 1-877-336-2627 (1-877-FEMA MAP) or by letter addressed to the LOMC Clearinghouse, 847 South Pickett Street, Alexandria, VA 22304-4605. Additional Information about the NFIP is available on our website at http://www.fema.gov/nfip.

Patrick "Rick" F. Sacbibit, P.E., Branch Chief Engineering Services Division

Federal Insurance and Mitigation Administration 16-08-0727P 102-I-A-0

^{*} FIRM - Flood Insurance Rate Map

Page 2 of 6 Issue Date: October 19, 2016 Effective Date: March 6, 2017 Case No.: 16-08-0727P LOMR-APP



Federal Emergency Management Agency

Washington, D.C. 20472

LETTER OF MAP REVISION DETERMINATION DOCUMENT (CONTINUED)

OTHER FLOODING SOURCES AFFECTED BY THIS REVISION

FLOODING SOURCES & REVISED REACHES

North Leach Creek - From the confluence with Leach Creek to approximately 230 feet upstream of G Road.

	SUMMARY OF REVISIONS			
Flooding Source	Effective Flooding	Revised Flooding	Increases	Decreases
North Leach Creek	BFEs	BFEs	YES	YES
	Zone AE	Zone AE	YES	YES
	Zone X (shaded)	Zone X (shaded)	YES	NONE

This determination is based on the flood data presently available. The enclosed documents provide additional information regarding this determination. If you have any questions about this document, please contact the FEMA Map Information eXchange toll free at 1-877-336-2627 (1-877-FEMA MAP) or by letter addressed to the LOMC Clearinghouse, 847 South Pickett Street, Alexandria, VA 22304-4605. Additional Information about the NFIP is available on our website at http://www.fema.gov/nfip.

Patrick "Rick" F. Sacbibit, P.E., Branch Chief Engineering Services Division Federal Insurance and Mitigation Administration

Page 3 of 6 Issue Date: October 19, 2016 Effective Date: March 6, 2017 Case No.: 16-08-0727P LOMR-APP



Federal Emergency Management Agency

Washington, D.C. 20472

LETTER OF MAP REVISION **DETERMINATION DOCUMENT (CONTINUED)**

OTHER COMMUNITIES AFFECTED BY THIS REVISION

CID Number: 080115 Mesa County, Colorado Name:

AFFECTED MAP PANELS AFFECTED PORTIONS OF THE FLOOD INSURANCE STUDY REPORT DATE OF EFFECTIVE FLOOD INSURANCE STUDY: October 16, 2012 DATE: October 16, 2012 TYPE: FIRM* NO.: 08077C0802G

TYPE: FIRM* NO.: 08077C0468G DATE: October 16, 2012 PROFILES: 57P, 57P(a)

SUMMARY OF DISCHARGES TABLE: 3

This determination is based on the flood data presently available. The enclosed documents provide additional information regarding this determination. If you have any questions about this document, please contact the FEMA Map Information eXchange toll free at 1-877-336-2627 (1-877-FEMA MAP) or by letter addressed to the LOMC Clearinghouse, 847 South Pickett Street, Alexandria, VA 22304-4605. Additional Information about the NFIP is available on our website at http://www.fema.gov/nfip.

> Patrick "Rick" F. Sacbibit, P.E., Branch Chief **Engineering Services Division** Federal Insurance and Mitigation Administration

Page 4 of 6 Issue Date: October 19, 2016 Effective Date: March 6, 2017 Case No.: 16-08-0727P LOMR-APP



Federal Emergency Management Agency

Washington, D.C. 20472

LETTER OF MAP REVISION DETERMINATION DOCUMENT (CONTINUED)

COMMUNITY INFORMATION

APPLICABLE NFIP REGULATIONS/COMMUNITY OBLIGATION

We have made this determination pursuant to Section 206 of the Flood Disaster Protection Act of 1973 (P.L. 93-234) and in accordance with the National Flood Insurance Act of 1968, as amended (Title XIII of the Housing and Urban Development Act of 1968, P.L. 90-448), 42 U.S.C. 4001-4128, and 44 CFR Part 65. Pursuant to Section 1361 of the National Flood Insurance Act of 1968, as amended, communities participating in the NFIP are required to adopt and enforce floodplain management regulations that meet or exceed NFIP criteria. These criteria, including adoption of the FIS report and FIRM, and the modifications made by this LOMR, are the minimum requirements for continued NFIP participation and do not supersede more stringent State/Commonwealth or local requirements to which the regulations apply.

NFIP regulations Subparagraph 60.3(b)(7) requires communities to ensure that the flood-carrying capacity within the altered or relocated portion of any watercourse is maintained. This provision is incorporated into your community's existing floodplain management ordinances; therefore, responsibility for maintenance of the altered or relocated watercourse, including any related appurtenances such as bridges, culverts, and other drainage structures, rests with your community. We may request that your community submit a description and schedule of maintenance activities necessary to ensure this requirement.

COMMUNITY REMINDERS

We based this determination on the 1-percent-annual-chance discharges computed in the submitted hydrologic model. Future development of projects upstream could cause increased discharges, which could cause increased flood hazards. A comprehensive restudy of your community's flood hazards would consider the cumulative effects of development on discharges and could, therefore, indicate that greater flood hazards exist in this area.

Your community must regulate all proposed floodplain development and ensure that permits required by Federal and/or State/Commonwealth law have been obtained. State/Commonwealth or community officials, based on knowledge of local conditions and in the interest of safety, may set higher standards for construction or may limit development in floodplain areas. If your State/Commonwealth or community has adopted more restrictive or comprehensive floodplain management criteria, those criteria take precedence over the minimum NFIP requirements.

We will not print and distribute this LOMR to primary users, such as local insurance agents or mortgage lenders; instead, the community will serve as a repository for the new data. We encourage you to disseminate the information in this LOMR by preparing a news release for publication in your community's newspaper that describes the revision and explains how your community will provide the data and help interpret the NFIP maps. In that way, interested persons, such as property owners, insurance agents, and mortgage lenders, can benefit from the information.

This determination is based on the flood data presently available. The enclosed documents provide additional information regarding this determination. If you have any questions about this document, please contact the FEMA Map Information eXchange toll free at 1-877-336-2627 (1-877-FEMA MAP) or by letter addressed to the LOMC Clearinghouse, 847 South Pickett Street, Alexandria, VA 22304-4605. Additional Information about the NFIP is available on our website at http://www.fema.gov/nfip.

Patrick "Rick" F. Sacbibit, P.E., Branch Chief Engineering Services Division Federal Insurance and Mitigation Administration

Page 5 of 6 Issue Date: October 19, 2016 Effective Date: March 6, 2017 Case No.: 16-08-0727P LOMR-APP



Federal Emergency Management Agency

Washington, D.C. 20472

LETTER OF MAP REVISION DETERMINATION DOCUMENT (CONTINUED)

We have designated a Consultation Coordination Officer (CCO) to assist your community. The CCO will be the primary liaison between your community and FEMA. For information regarding your CCO, please contact:

Ms. Jeanine D. Petterson
Director, Mitigation Division
Federal Emergency Management Agency, Region VIII
Denver Federal Center, Building 710
P.O. Box 25267
Denver, CO 80225-0267
(303) 235-4830

STATUS OF THE COMMUNITY NFIP MAPS

We will not physically	revise and republish the FIRM and FIS report for your community to reflect the modifications made by this
LOMR at this time. V	When changes to the previously cited FIRM panel(s) and FIS report warrant physical revision and republication in
the future, we will inco	orporate the modifications made by this LOMR at that time.

This determination is based on the flood data presently available. The enclosed documents provide additional information regarding this determination. If you have any questions about this document, please contact the FEMA Map Information eXchange toll free at 1-877-336-2627 (1-877-FEMA MAP) or by letter addressed to the LOMC Clearinghouse, 847 South Pickett Street, Alexandria, VA 22304-4605. Additional Information about the NFIP is available on our website at http://www.fema.gov/nfip.

Patrick "Rick" F. Sacbibit, P.E., Branch Chief Engineering Services Division Federal Insurance and Mitigation Administration

Page 6 of 6 Issue Date: October 19, 2016 Effective Date: March 6, 2017 Case No.: 16-08-0727P LOMR-APP



Federal Emergency Management Agency

Washington, D.C. 20472

LETTER OF MAP REVISION DETERMINATION DOCUMENT (CONTINUED)

PUBLIC NOTIFICATION OF REVISION

A notice of changes will be published in the *Federal Register*. This information also will be published in your local newspaper on or about the dates listed below, and through FEMA's Flood Hazard Mapping website at https://www.floodmaps.fema.gov/fhm/bfe_status/bfe_main.asp

LOCAL NEWSPAPER Name: The Daily Sentinel

Dates: October 28, 2016 and November 4, 2016

Within 90 days of the second publication in the local newspaper, any interested party may request that we reconsider this determination. Any request for reconsideration must be based on scientific or technical data. Therefore, this letter will be effective only after the 90-day appeal period has elapsed and we have resolved any appeals that we receive during this appeal period. Until this LOMR is effective, the revised flood hazard determination presented in this LOMR may be changed.

This determination is based on the flood data presently available. The enclosed documents provide additional information regarding this determination. If you have any questions about this document, please contact the FEMA Map Information eXchange toll free at 1-877-336-2627 (1-877-FEMA MAP) or by letter addressed to the LOMC Clearinghouse, 847 South Pickett Street, Alexandria, VA 22304-4605. Additional Information about the NFIP is available on our website at http://www.fema.gov/nfip.

Patrick "Rick" F. Sacbibit, P.E., Branch Chief Engineering Services Division Federal Insurance and Mitigation Administration

Table 3 - Summary of Discharges

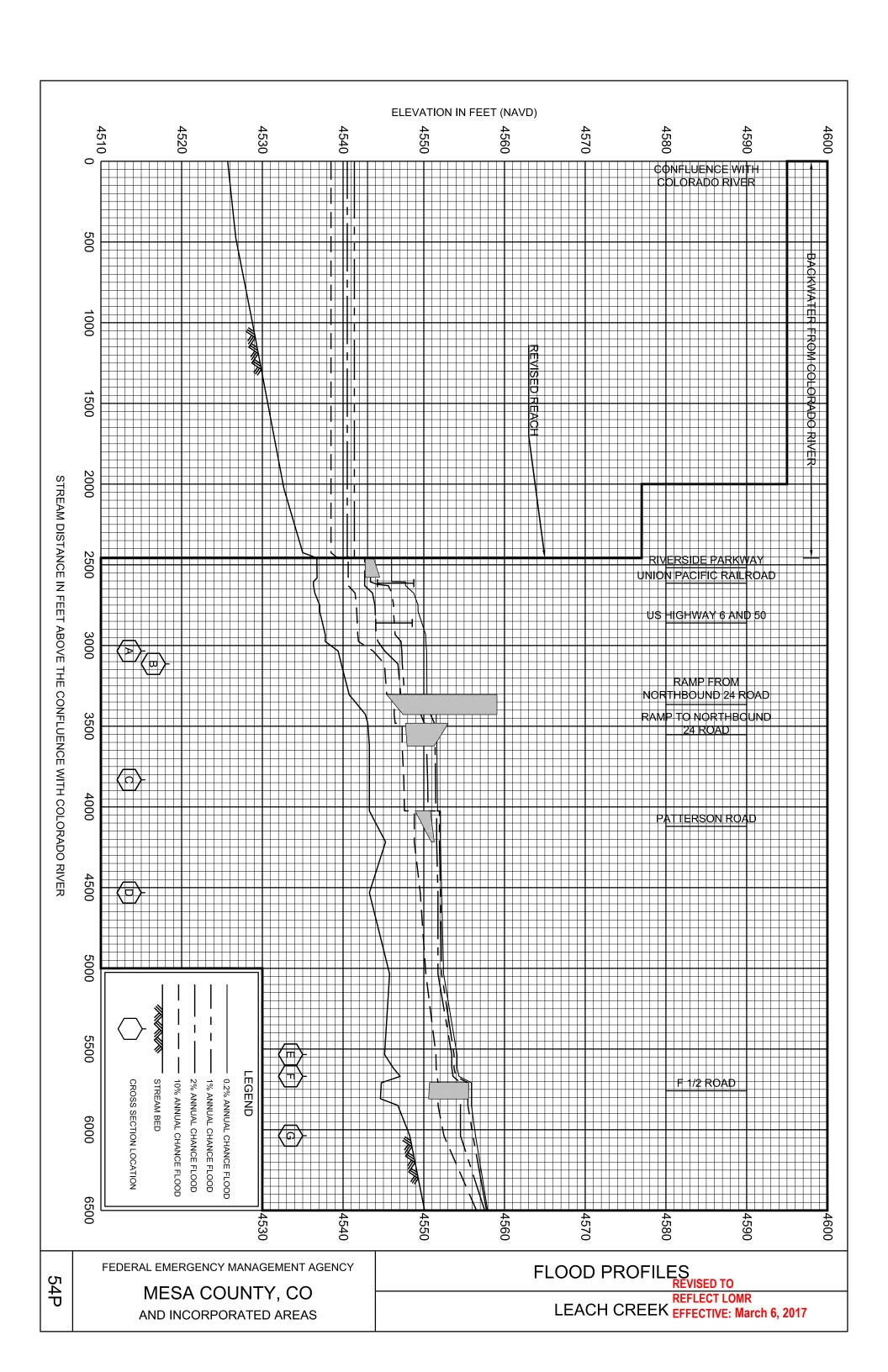
		Peak Discharges (cfs)			
	Drainage Area	10-Percent-	2-Percent-	1-Percent-	0.2-Percent-
Flooding Source and Location	(Square Miles)	Annual-Chance	Annual-Chance	Annual-Chance	Annual Chance
Kannah Creek					
At Confluence with Indian Creek	133.22	649	2,651	4,271	9,102
At Confluence with North Fork Kannah Creek	98.13	291	1,649	2,843	6,545
1.9 miles upstream of Divide Road	71.31	251	1,362	2,329	5,317
At Upper Kannah Creek Road Bridge	57.52	190	1,007	1,708	3,879
Leach Creek					
Downstream of River Road	21.99	639	1,243	1,465	2,408
Upstream of Confluence with Ranchmen's Ditch	15.4	596	1,176	1,452	2,388
Upstream of F ½ Road	15.02	422	881	1,118	1,343
Approximately 40 feet downstream of 24 ¼ Road	14.18	312	627	791	1,245
Approximately 420 feet downstream of Summer Hill Way	13.54	293	617	790	1,330
Downstream of Government Highline Canal	12.21	84	172	220	756
Little Salt Wash At Denver and Rio Grande Western Railroad	33	1,500	3,170	4,300	8,100
REVISE	D DATA	RE	VISED TO FLECT LOMR FECTIVE: March 6	, 2017	

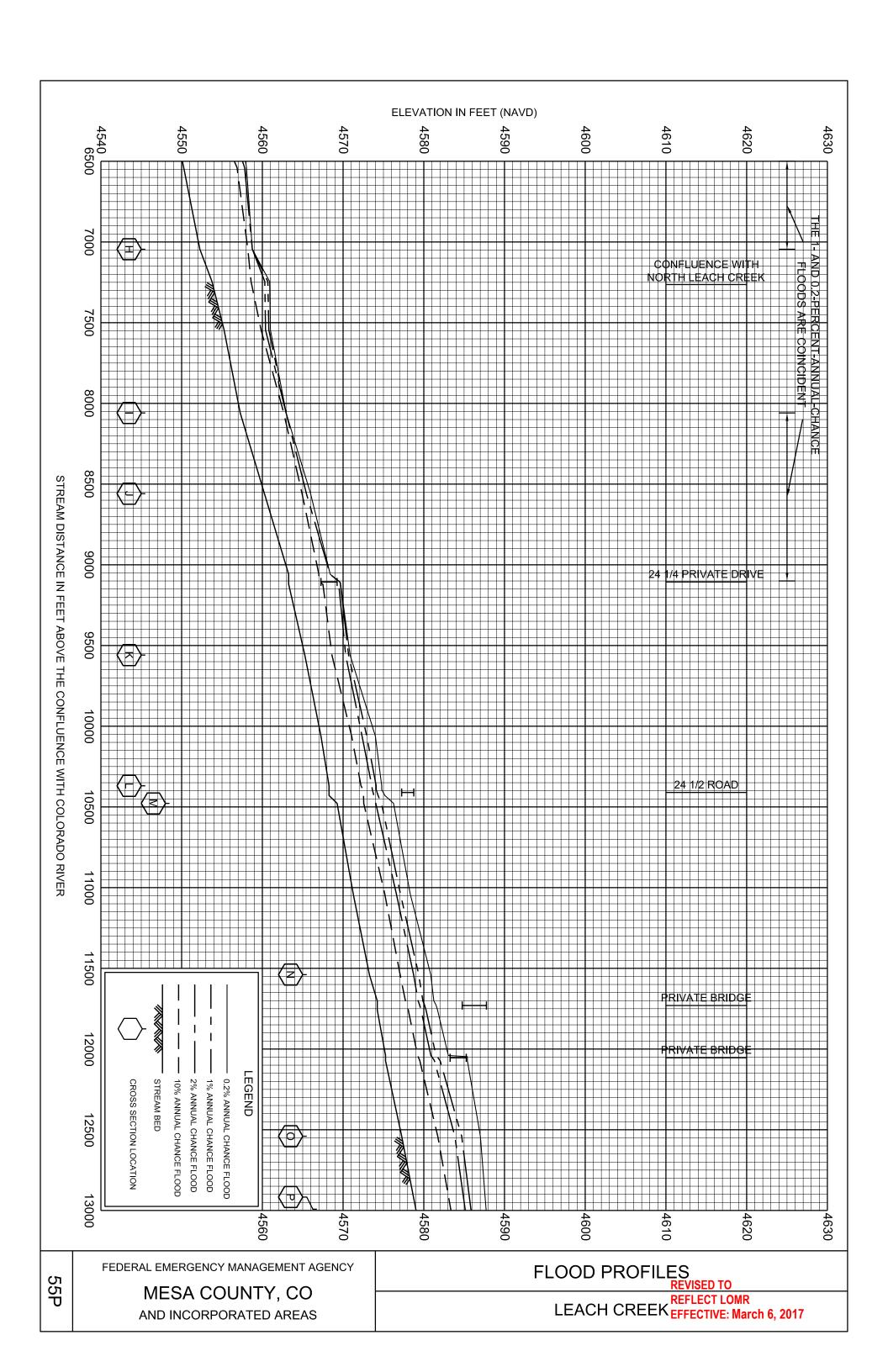
¹ Peak discharges shown were used in entire study reach

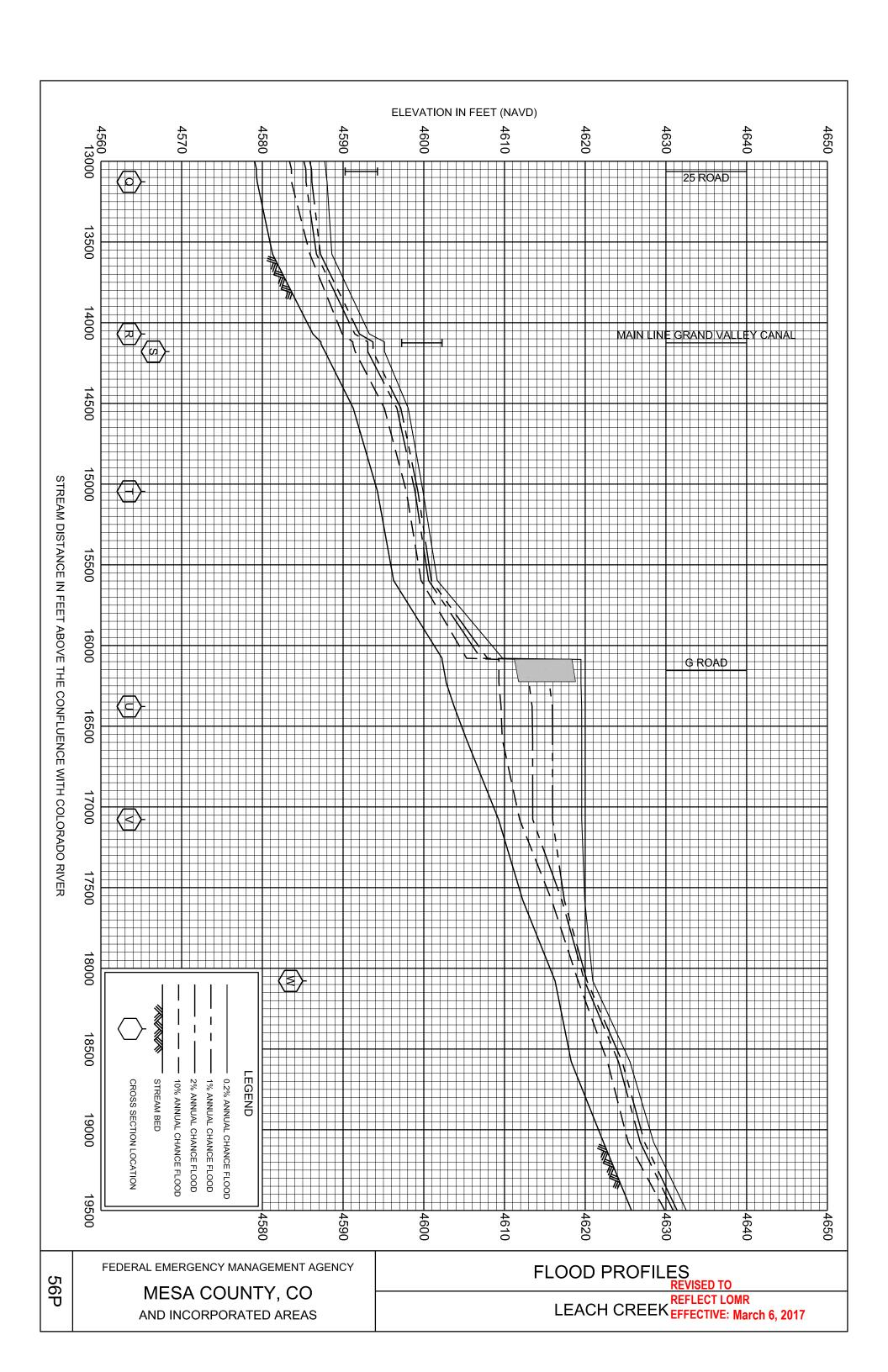
North Leach Creek					
Approximately 230 feet upstream of G Road	9.26	127	370	548	1,050
Approximately 520 feet upstream of the confluence with Leach Creek	9.26	127	370	526	656
	†				
Plateau Creek					
At Confluence with Grove Creek	316.6	2,880	4,000	4,850	6,900
At Confluence with Buzzard Creek	295.1	2,780	3,850	4,660	6,700
At Eastern Corporate Limits of the Town of Collbran	113.3	1,325	1,800	2,100	2,920
Ranchmen's Ditch					
At 26 Road	4.22	305	489	603	1,245
	REVISED DAT	-A			

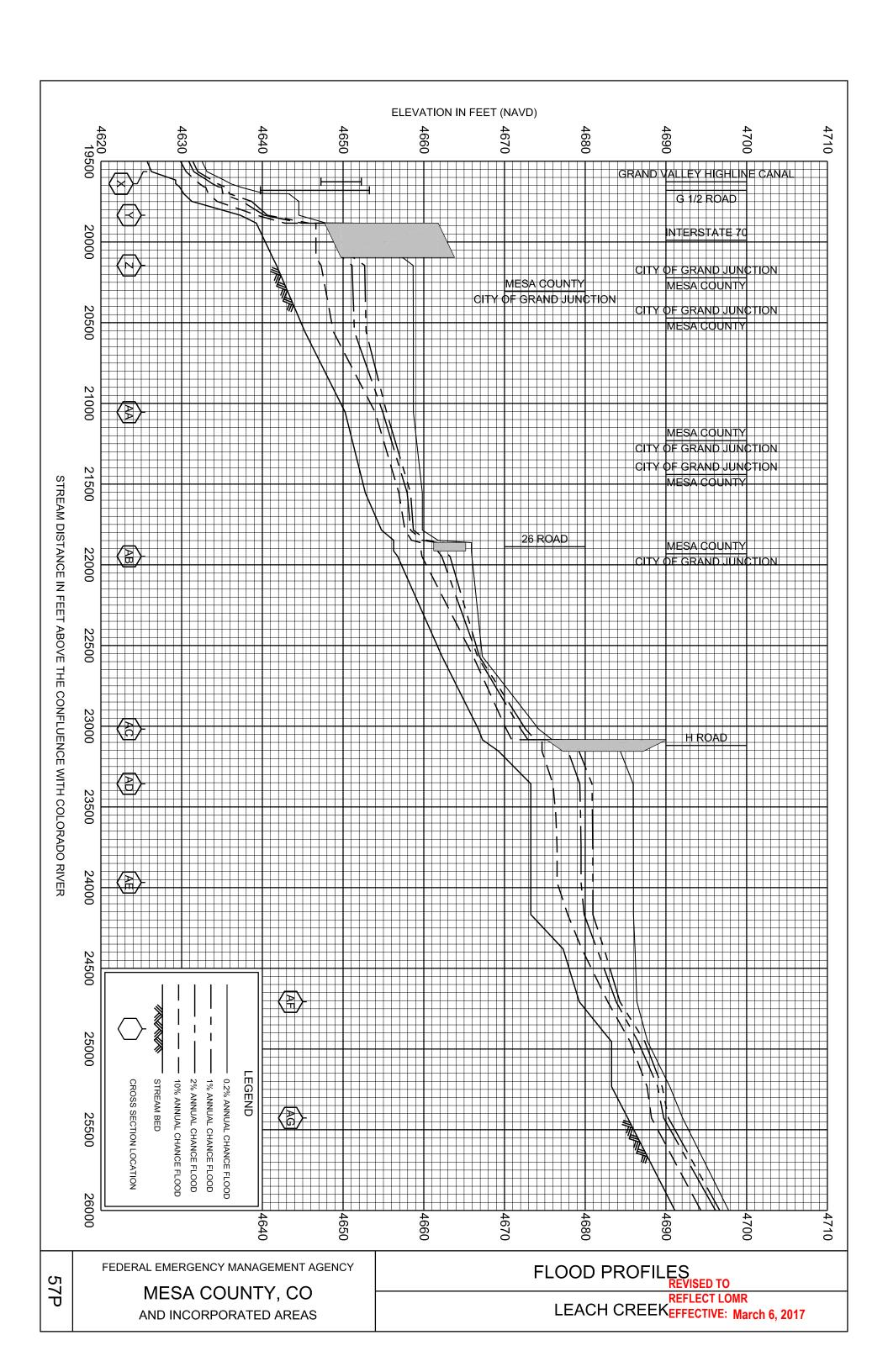
REVISED TO REFLECT LOMR

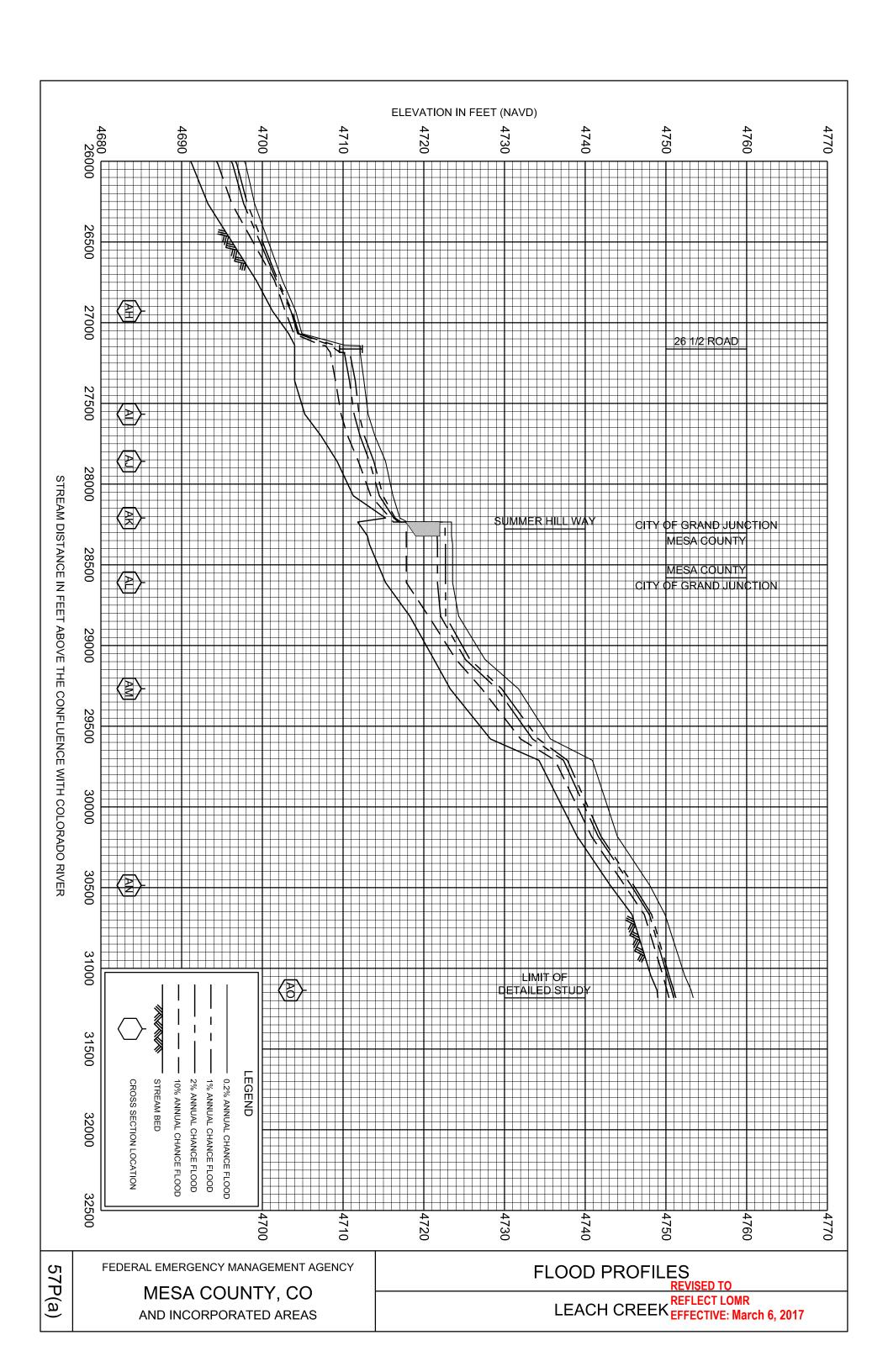
EFFECTIVE: March 6, 2017

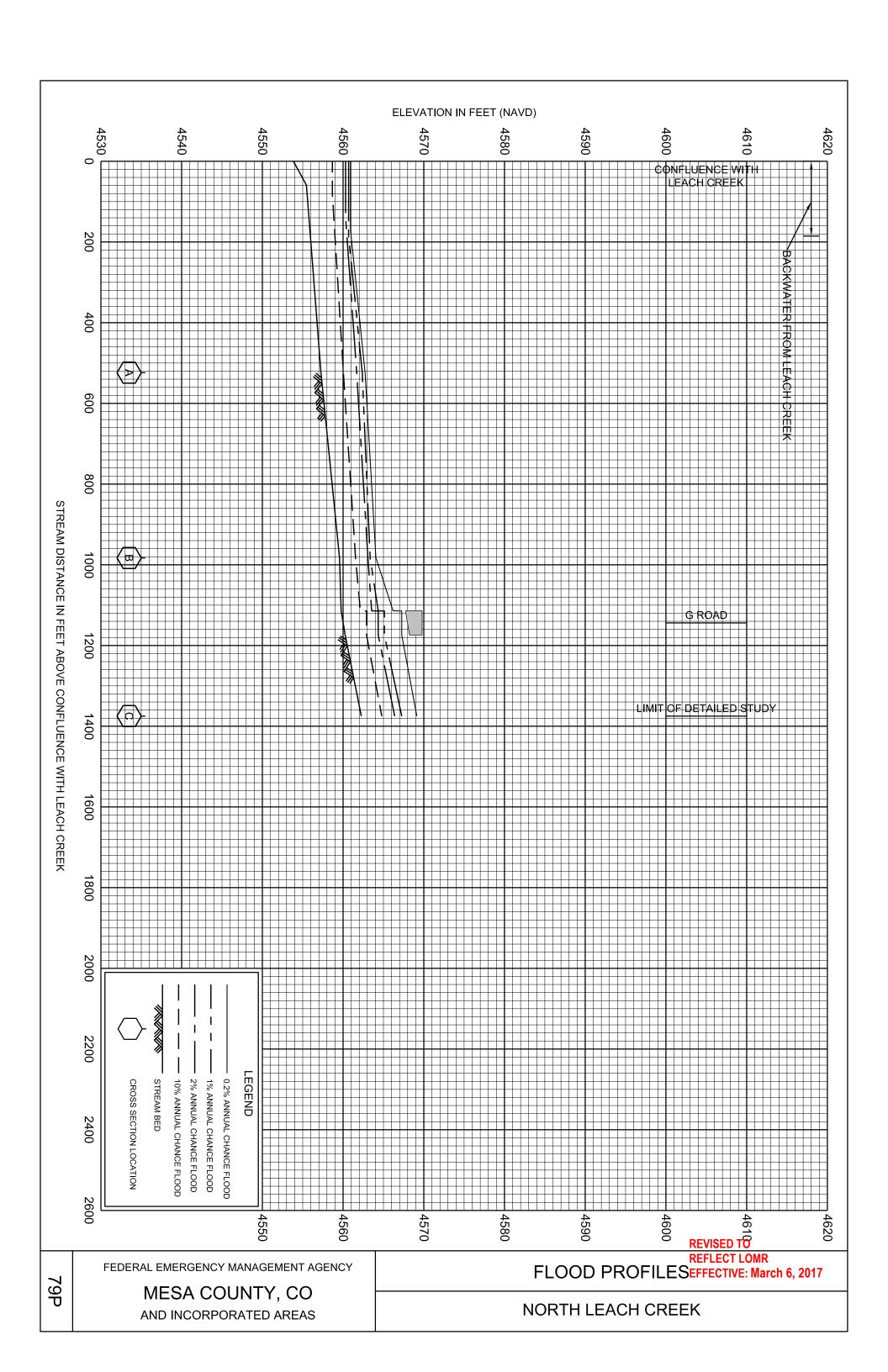


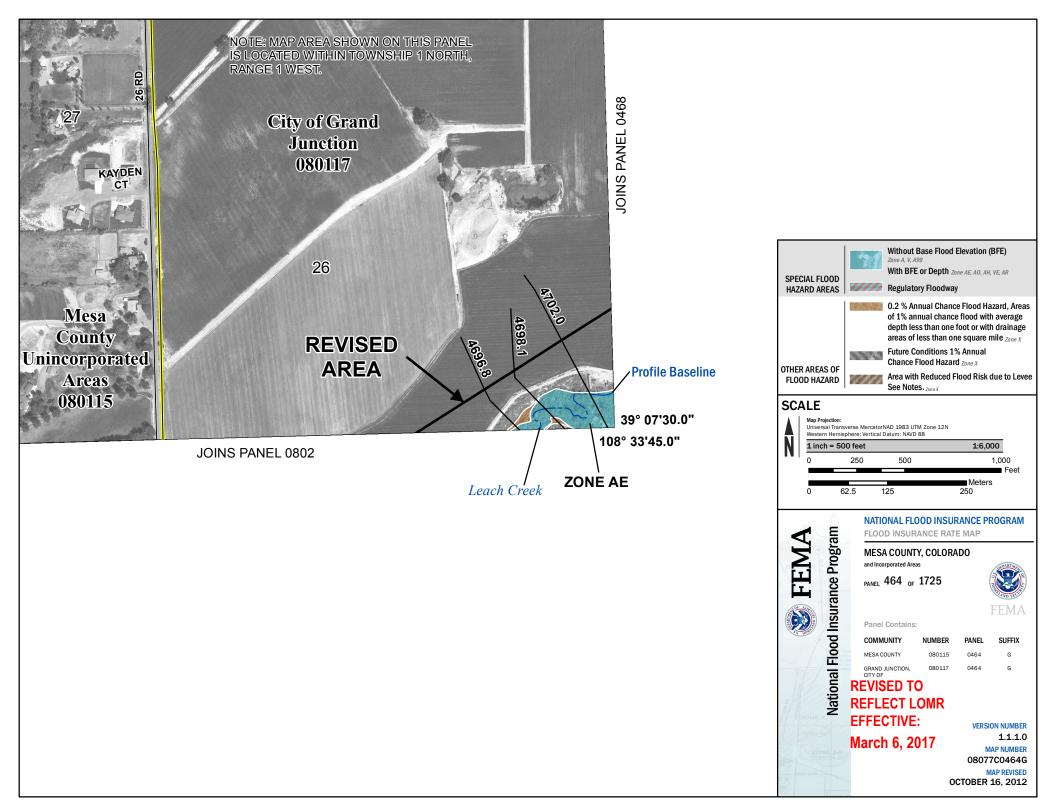


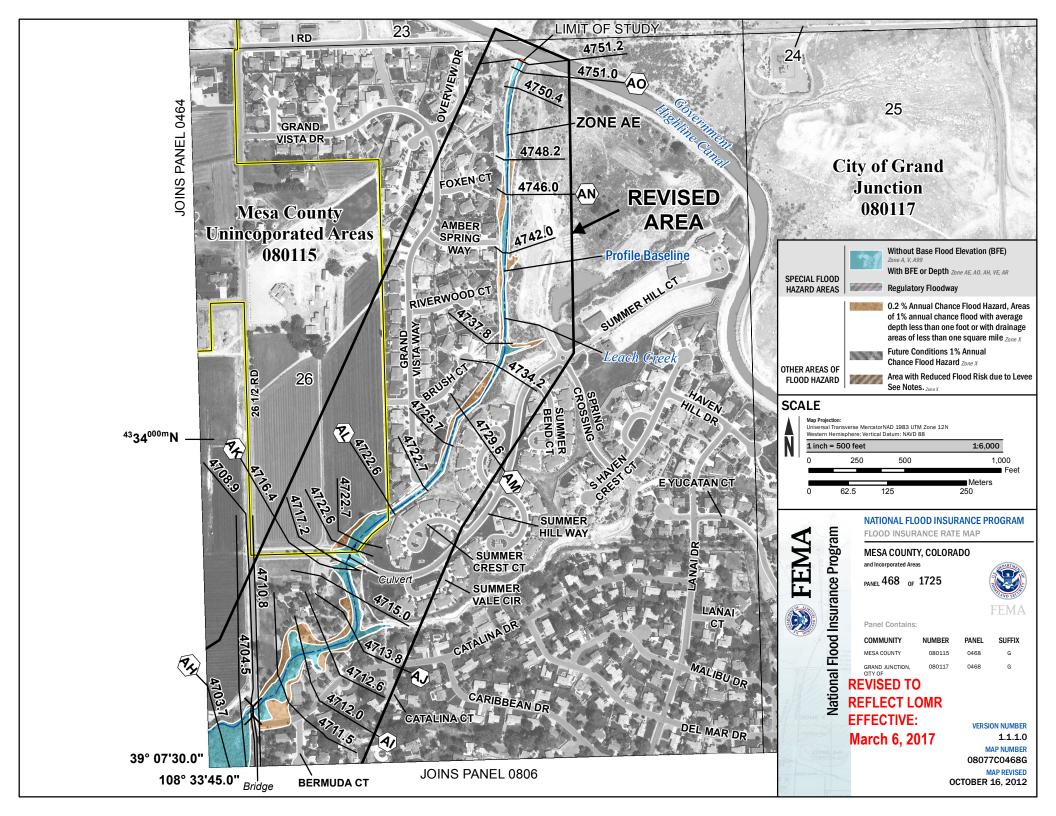


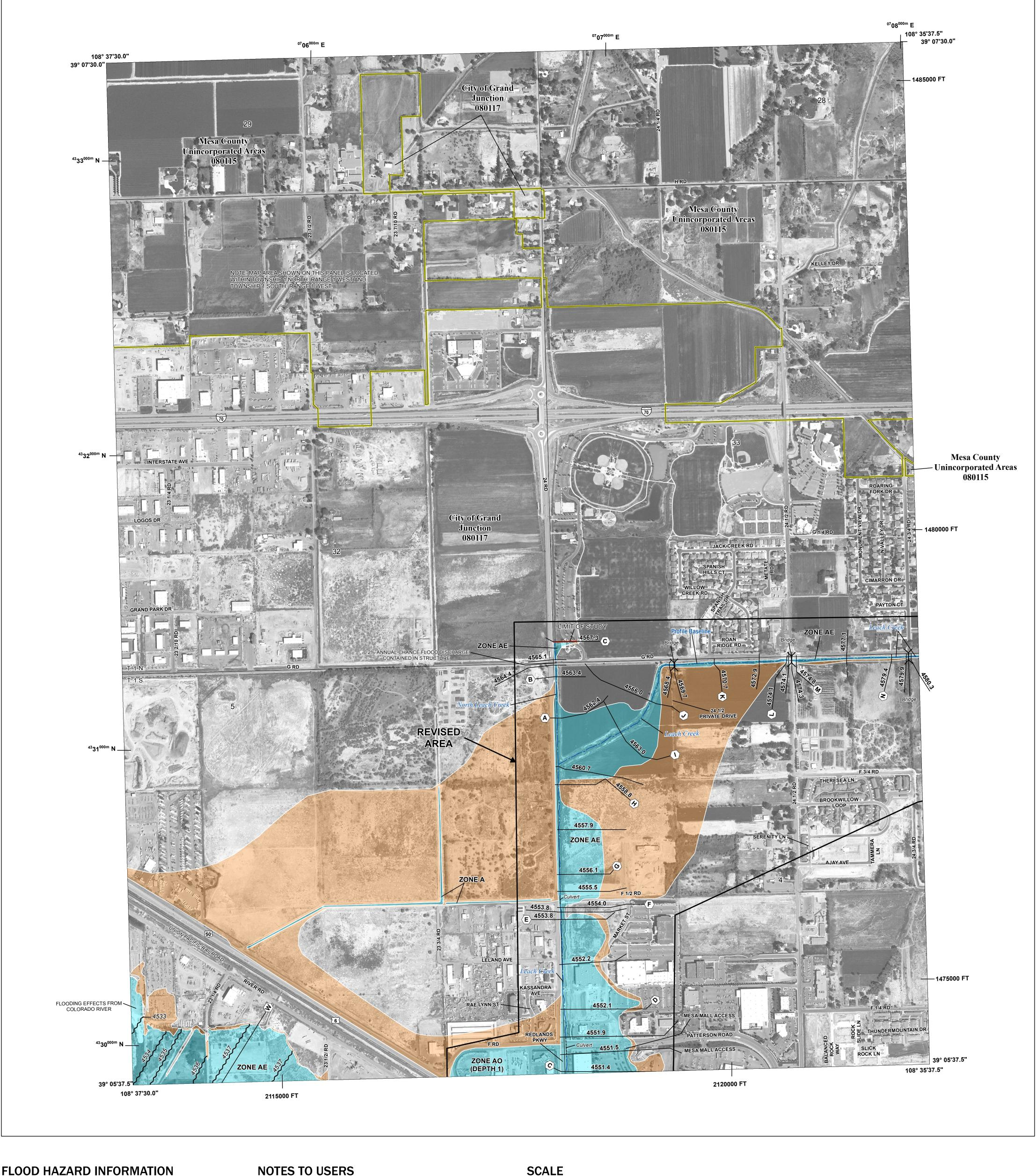






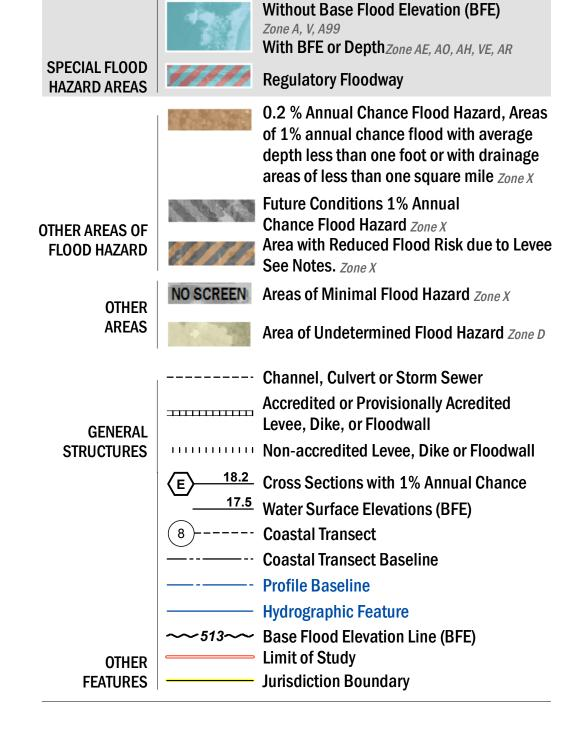






FLOOD HAZARD INFORMATION

SEE FIS REPORT FOR DETAILED LEGEND AND INDEX MAP FOR FIRM PANEL LAYOUT THE INFORMATION DEPICTED ON THIS MAP AND SUPPORTING **DOCUMENTATION ARE ALSO AVAILABLE IN DIGITAL FORMAT AT** HTTP://MSC.FEMA.GOV



For information and questions about this map, available products associated with this FIRM including historic versions of this FIRM, how to order products or the National Flood Insurance Program in general, please call the FEMA Map Information eXchange at 1-877-FEMA-MAP (1-877-336-2627) or visit the FEMA Map Service Center website at http://msc.fema.gov. Available products may include previously issued Letters of Map Change, a Flood Insurance Study Report, and/or digital versions of this map. Many of these products can be ordered or obtained directly from the website. Users may determine the current map date for each FIRM panel by visiting the FEMA Map Service Center website or by calling the FEMA Map Information eXchange.

Communities annexing land on adjacent FIRM panels must obtain a current copy of the adjacent panel as well as the current FIRM Index. These may be ordered directly from the Map Service Center at the number listed above. For community and countywide map dates refer to the Flood Insurance Study report for this jurisdiction. To determine if flood insurance is available in this community, contact your Insurance agent or call the National Flood Insurance Program at 1-800-638-6620.

Base map information shown on this FIRM was provided in digital format by the United States Geological Survey (USGS). This information was derived from digital orthophotography at a 2-foot resolution from photography dated

Local vertical monuments were used to create this map. To obtain current monument information, please contact the [community contact information, phone number] or visit the website at [website address].

ACCREDITED LEVEE: Check with your local community to obtain more information, such as the estimated level of protection provided (which may exceed the 1-percent-annual-chance level) and Emergency Action Plan, on the levee system(s) shown as providing protection for areas on this panel. To mitigate flood risk in residual risk areas, property owners and residents are encouraged to consider flood insurance and floodproofing or other protective measures. For more information on flood insurance, interested parties should visit the FEMA Website at http://www.fema.gov/business/nfip/index.shtm.

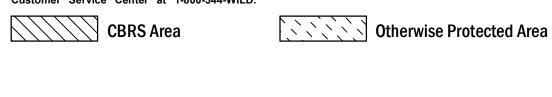
PROVISIONALLY ACCREDITED LEVEE: Check with your local community to obtain more information, such as the estimated level of protection provided (which may exceed the 1-percent- annual-chance level) and Emergency Action Plan, on the levee system(s) shown as providing protection for areas on this panel. To maintain accreditation, the levee owner or community is required to submit the data and documentation necessary to comply with Section 65.10 of the NFIP regulations by (_____, ____). If the community or owner does not provide the necessary data and documentation or if the data and documentation provided indicate the levee system does not comply with Section 65.10 requirements, FEMA will revise the flood hazard and risk information for this area to reflect de-accreditation of the levee system. To mitigate flood risk in residual risk areas, property owners and residents are encouraged to consider flood insurance and floodproofing or other protective measures. For more information on flood insurance, interested parties should visit the FEMA Website


LIMIT OF MODERATE WAVE ACTION: Zone AE has been divided by a Limit of Moderate Wave Action (LiMWA). The LiMWA represents the approximate landward limit of the 1.5-foot breaking wave. The effects of wave hazards between the VE Zone and the LiMWA (or between the shoreline and the LiMWA for areas where VE Zones are not identified) will be similar to, but less severe than those in the VE Zone.

Limit of Moderate Wave Action (LiMWA)

at http://www.fema.gov/business/nfip/index.shtm.

This map includes approximate boundaries of the CBRS for informational purposes only. Flood insurance is not available within CBRS areas for structures that are newly built or substantially improved on or after the date(s) indicated on the map. For more information see http://www.fws.gov/cbra, the FIS Report, or call the U.S. Fish and Wildlife Service Customer Service Center at 1-800-344-WILD.





PANEL LOCATOR

<mark>M</mark> esa County	0475	0464			
0782	0801	0802			
0784	0803	0804 *PANEL NOT PRINTED			

NATIONAL FLOOD INSURANCE PROGRAM Program FLOOD INSURANCE RATE MAP MESA COUNTY, COLORADO

AND INCORPORATED AREAS

PANEL 801 OF 1725



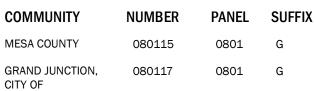
Panel Contains:

Insurance

Flood

National

FEMA



CITY OF **REVISED TO**

REFLECT LOMR EFFECTIVE: March 6, 2017

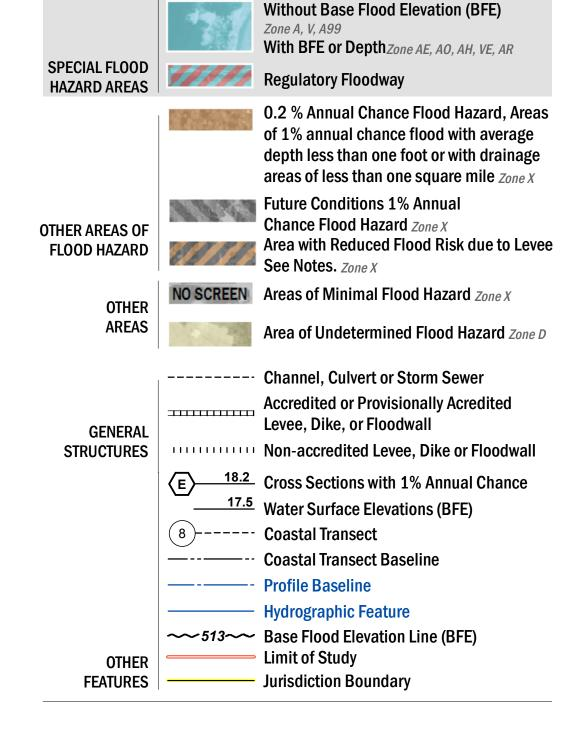
> **VERSION NUMBER** 1.1.1.0 **MAP NUMBER** 08077C0801G MAP REVISED

> > OCTOBER 16, 2012





SEE FIS REPORT FOR DETAILED LEGEND AND INDEX MAP FOR FIRM PANEL LAYOUT THE INFORMATION DEPICTED ON THIS MAP AND SUPPORTING **DOCUMENTATION ARE ALSO AVAILABLE IN DIGITAL FORMAT AT** HTTP://MSC.FEMA.GOV



For information and questions about this map, available products associated with this FIRM including historic versions of this FIRM, how to order products or the National Flood Insurance Program in general, please call the FEMA Map Information eXchange at 1-877-FEMA-MAP (1-877-336-2627) or visit the FEMA Map Service Center website at http://msc.fema.gov. Available products may include previously issued Letters of Map Change, a Flood Insurance Study Report, and/or digital versions of this map. Many of these products can be ordered or obtained directly from the website. Users may determine the current map date for each FIRM panel by visiting the FEMA Map Service Center website or by calling the FEMA Map Information eXchange.

Communities annexing land on adjacent FIRM panels must obtain a current copy of the adjacent panel as well as the current FIRM Index. These may be ordered directly from the Map Service Center at the number listed above. For community and countywide map dates refer to the Flood Insurance Study report for this jurisdiction. To determine if flood insurance is available in this community, contact your Insurance agent or call the National Flood Insurance Program at 1-800-638-6620.

Base map information shown on this FIRM was provided in digital format by the United States Geological Survey (USGS). This information was derived from digital orthophotography at a 2-foot resolution from photography dated

Local vertical monuments were used to create this map. To obtain current monument information, please contact the [community contact information, phone number] or visit the website at [website address].

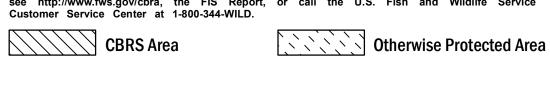
ACCREDITED LEVEE: Check with your local community to obtain more information, such as the estimated level of protection provided (which may exceed the 1-percent-annual-chance level) and Emergency Action Plan, on the levee system(s) shown as providing protection for areas on this panel. To mitigate flood risk in residual risk areas, property owners and residents are encouraged to consider flood insurance and floodproofing or other protective measures. For more information on flood insurance, interested parties should visit the FEMA Website at http://www.fema.gov/business/nfip/index.shtm.


PROVISIONALLY ACCREDITED LEVEE: Check with your local community to obtain more information, such as the estimated level of protection provided (which may exceed the 1-percent- annual-chance level) and Emergency Action Plan, on the levee system(s) shown as providing protection for areas on this panel. To maintain accreditation, the levee owner or community is required to submit the data and documentation necessary to comply with Section 65.10 of the NFIP regulations by (____, ____). If the community or owner does not provide the necessary data and documentation or if the data and documentation provided indicate the levee system does not comply with Section 65.10 requirements, FEMA will revise the flood hazard and risk information for this area to reflect de-accreditation of the levee system. To mitigate flood risk in residual risk areas, property owners and residents are encouraged to consider flood insurance and floodproofing or other protective measures. For more information on flood insurance, interested parties should visit the FEMA Website at http://www.fema.gov/business/nfip/index.shtm.

LIMIT OF MODERATE WAVE ACTION: Zone AE has been divided by a Limit of Moderate Wave Action (LiMWA). The LiMWA represents the approximate landward limit of the 1.5-foot breaking wave. The effects of wave hazards between the VE Zone and the LiMWA (or between the shoreline and the LiMWA for areas where VE Zones are not identified) will be similar to, but less severe than those in the VE Zone.

Limit of Moderate Wave Action (LiMWA)

This map includes approximate boundaries of the CBRS for informational purposes only. Flood insurance is not available within CBRS areas for structures that are newly built or substantially improved on or after the date(s) indicated on the map. For more information see http://www.fws.gov/cbra, the FIS Report, or call the U.S. Fish and Wildlife Service Customer Service Center at 1-800-344-WILD.





PANEL LOCATOR

Mesa County	0464	0468
0801	0802	0806
0803	0804	0810 *PANEL NOT PRINTED

NATIONAL FLOOD INSURANCE PROGRAM Program FLOOD INSURANCE RATE MAP

MESA COUNTY, COLORADO

AND INCORPORATED AREAS

PANEL 802 OF 1725

FEMA

Insurance

Flood

National

Panel Contains:

COMMUNITY NUMBER PANEL SUFFIX MESA COUNTY 080115 0802 GRAND JUNCTION, 080117 0802 CITY OF

REVISED TO REFLECT LOMR

EFFECTIVE: March 6, 2017

VERSION NUMBER 1.1.1.0 **MAP NUMBER** 08077C0802G MAP REVISED OCTOBER 16, 2012 NOTE: MAP AREA SHOWN ON THIS PANEL IS LOCATED WITHIN TOWNSHIP 1 SOUTH, RANGE 1 WEST.

