CITY OF GRAND JUNCTION, COLORADO ORDINANCE 4849

AN ORDINANCE APPROVING A REZONE TO PLANNED DEVELOPMENT (PD) AND AN OUTLINE DEVELOPMENT PLAN (ODP) FOR THE RIVERFRONT AT DOS RIOS

LOCATED ON THE NORTHEAST BANK OF THE COLORADO RIVER BETWEEN HIGHWAY 50 AND HALE AVENUE

Recitals:

The requested Planned Development (PD) zoning and Outline Development Plan (ODP) will establish the uses, standards and general configuration of the proposed Riverfront at Dos Rios mixed use development on approximately 56.8 acres located on the northeast bank of the Colorado River between Highway 50 and Hale Avenue. The request for the rezone and ODP have been submitted in accordance with the Zoning and Development Code (Code).

This Planned Development zoning ordinance will establish the standards, default zoning of Business Park (BP), land uses and design standards and guidelines for the ODP for the Riverfront at Dos Rios.

In public hearings, the Planning Commission and City Council reviewed the request for the proposed ODP and determined that the ODP satisfied the criteria of the Code and is consistent with the purpose and intent of the Comprehensive Plan. Furthermore, it was determined that the proposed ODP has achieved "long-term community benefits" by effective infrastructure design; providing for ongoing and enhanced recreational opportunities; protection and/or preservation of natural resources, habitat areas and natural features; and innovative design.

NOW, THEREFORE, BE IT ORDAINED BY THE CITY COUNCIL OF THE CITY OF GRAND JUNCTION THAT THE AREA DESCRIBED BELOW IS ZONED TO PLANNED DEVELOPMENT WITH THE FOLLOWING DEFAULT ZONE AND STANDARDS:

A. This Ordinance applies to the following described properties and depicted in Exhibit A:

ALL of Lots 3, 4, 5, 6, 7 and that portion of Lot 9 lying East of the East edge of water for the Colorado River, Jarvis Subdivision Filing One, as same is recorded with Reception Number 2790938, TOGETHER WITH, Lot 13 of Jarvis Subdivision Filing Three, as same is recorded with Reception Number 2834555, all in the Public Records of Mesa County, Colorado, including all public rights of way within said Jarvis Subdivisions Filings One and Three.

CONTAINING 56.8 Acres, more or less, as described.

- B. The Riverfront at Dos Rios Outline Development Plan (Exhibit B) is approved with the Findings of Fact and Conclusions listed in the Staff Report, including attachments and exhibits.
- C. Phasing of the Riverfront at Dos Rios Planned Development shall be per the validity standards of GJMC Section 21.02.080(n).
- D. If the Planned Development approval expires or becomes invalid for any reason, the properties shall be fully subject to the default standards of the BP Zoning District.
- E. The default zone shall be BP with the following deviations to the dimensional standards. Additions/revisions noted in red type.

Employment, Light Manufacturing, I	Multifamily, Ret	ail, Comme	rcial Services						
Lot									
Area (min. acres) Width (min. ft.) Frontage (min. ft.)		1 No Minimum except .5 in LI/C 100 25 n/a							
						Setback	Principal		Accessory
						Front (min. ft.)	45 <mark>0-10*</mark>		25 10
Side (min. ft.)	0		45 <mark>3</mark>						
Side abutting residential (min. ft.)	40		5						
Rear (min. ft.)	10 0		25 <mark>5</mark>						
Bulk									
Lot Coverage (max.)		n/a							
Height (max. ft.)		65 except 40 feet in Mixed Use Area							
Density (min.)		8 12 units/acre							
Density (max.)		24 units/acre No Max							
Building Size (max. sf)		n/a							

^{*} Refer to the Architectural standards

F. The allowed land uses shall be assigned by areas as depicted on the Outline Development Plan (ODP) and summarized in the table below. Uses will be as defined

and shall be consistent with GJMC Codes and Standards as amended. A = Allowed; C = Conditional Use; Blank = Not Allowed

ALLOWED LAND USE	Mixed Use	Light Industrial/Commercial	Mixed Use Outdoor Recreation	Parks and Recreation
Business Residence	Α	Α	Α	
Multifamily	A			
Single Family Attached *	A	•		
Home Occupation	А	Α	Α	
Small Group Living Facility	А			
Large Group Living Facility	А			
Unlimited Group Living Facility	А			
Rooming/Boarding House	А			
Colleges and Universities	А	Α		
Vocational, Technical and Trade Schools	Α	Α		
Community Activity Building	A	Α	Α	Α
All Other Community Service	A	Α	Α	Α
Museums, Art Galleries, Opera Houses, Libraries	А	Α		
General Day Care	А	Α		
Medical and Dental Clinics	A	Α		
Counseling Centers (Nonresident)	Α	Α		
All Other Hospital/Clinic	С	Α		
Physical and Mental Rehabilitation (Resident)	С			
Parks, Lakes, Reservoirs, Other Open Space	А	Α	А	Α
Religious Assembly	Α	Α	Α	
Boarding Schools	Α			
Elementary Schools	А			

ALLOWED LAND USE	Mixed Use	Light Industrial/Commercial	Mixed Use Outdoor Recreation	Parks and Recreation
Secondary Schools	А			(<
Utility Service Facilities (Underground)	Α	Α	Α	Α
All Other Utility, Basic	А	Α	Α	Α
Transmission Lines (Above Ground)	А	Α	Α	Α
Transmission Lines (Underground)	А	Α	Α	Α
All Other Utility Treatment, Production or Service Facility	С	С	С	С
Entertainment Event, Major				
Indoor Facilities	Α	С		
Outdoor Facilities	С	С	С	С
Hotels and Motels	Α	Α	Α	
Short-Term Rentals	Α	Α	Α	
General Offices	A	Α		
Recreation and Entertainment, Outdoor				
Campgrounds and Camps (nonprimitive)	Α		Α	
Resort Cabins and Lodges	Α		Α	
Amusement Park, Miniature Golf			Α	
Campgrounds, Primitive				Α
Swimming Pools, Community			Α	
All Other Outdoor Recreation			Α	Α
Recreation and Entertainment, Indoor				
Health Club	А	Α	Α	
Movie Theater, Skating Rink, Arcade	А			
All Other Indoor Recreation	А			
Alcohol Sales, Retail	Α			
Bar/Nightclub	А	Α	Α	
Animal Care/ Boarding/Sales, Indoor	А	Α		

ALLOWED LAND USE	Mixed Use	Light Industrial/Commercial	Mixed Use Outdoor Recreation	Parks and Recreation
Animal Care/ Boarding/Sales, Outdoor		Α		
Food Service, Restaurant (Including Alcohol Sales)	Α	Α	Α	
Farmers' Market	Α	Α	Α	
General Retail Sales, Indoor Operations, Display and Storage	Α	Α	Α	
Produce Stands	Α	Α	Α	
Personal Services	Α	Α		
All Other Retail Sales and Services	Α	Α	Α	
Manufacturing Indoor Operations and Storage				
Assembly		Α		
Food Products		Α		
Manufacturing/Processing		Α		
Manufacturing Indoor Operations and Outdoor Storage				
Assembly		Α		
Food Products		Α		
Manufacturing/Processing		Α		
Telecommunications Facilities				
Facilities on Wireless Master Plan Priority Site in Accordance with Wireless Master Plan Site-Specific Requirements	Α	Α	Α	Α
Temporary PWSF (e.g. COW)	Α	Α	Α	Α
Co-Location	Α	Α	Α	Α
Tower Replacement	Α	Α	Α	Α
Dual Purpose Facility	Α	Α	Α	Α
DAS and Small Cell Facilities	Α	Α	Α	Α
Base Station with Concealed Attached Antennas	Α	Α	Α	Α

ALLOWED LAND USE	Mixed Use	Light Industrial/Commercial	Mixed Use Outdoor Recreation	Parks and Recreation
Base Station with Non-Concealed Attached Antennas	С	С	С	С
Tower, Concealed	С	С	С	С
Bus/Commuter Stops	Α	Α	Α	Α

^{*} Single Family Attached. A one-family dwelling attached to one or more other one-family dwelling by common walls and located entirely on its own lot.

G. DESIGN GUIDELINES AND STANDARDS FOR THE DOS RIOS PLANNED DEVELOPMENT

1. SITE DEVELOPMENT

A. Access

In order to maximize the on-street parking available for residents, employees and customers of all properties within the development, site access to the public streets shall be minimized and shared to the greatest extent feasible.

B. Parking

Streets within Riverfront at Dos Rios shall be constructed and access controlled so as to allow and encourage on-street parking on both sides of the street. There will also be a common public parking lot located near the center of the development. Combined, there will be approximately 350 common parking spaces available for residents, employees, and customers of all properties within the development to utilize. In addition, it is anticipated that a number of uses within the development will be able to share parking due to overlapping hours of operation and demand.

1. Off-street parking for uses developed with the Riverfront at Dos Rios shall be minimized as much as feasible.

Mixed Use Areas 3 and 4: No Parking Requirement

All Other Areas: Provide 1 off-street parking space per residential unit and provide 25 percent of off-street parking as required by GJMC Section 21.06.050(c) for all other uses. An alternative parking plan may be provided

under 21.06.050(e)(e).

- 2. Off-street parking for multifamily or mixed use development shall not be located in the front yard setback. Parking shall be in the rear or side yards or that area which is less visible from public street rights-of-way or the Riverfront Trail.
- 3. Develop pedestrian links between the on-street sidewalk and building entrances and between parking areas and rear or side entrances or public access points.

C. Landscaping

The intent of landscaping within the Riverfront at Dos Rios is to create overall visual continuity throughout that is sensitive to, and blends with, the visual character of adjacent areas. Landscaping will enhance the aesthetics of the overall site, particularly as it is viewed from the perimeter public streets (Hale Avenue and Riverside Parkway) and from the Riverfront Trail.

- 1. Street Frontage Landscaping. Within all land use areas, the owner shall provide and maintain a minimum 10-foot wide street frontage landscape area adjacent to the public right-of-way except no street frontage landscaping is required when the setback for a building is 10 feet or less.
- 2. Parking Lot Landscaping. Perimeter and interior landscaping of parking lots is required per GJMC Section 21.06.040(c).
- 3. All other areas on any site not used for building, storage, parking, walks, access roads, loading areas and other outdoor hardscape areas, including adjacent undeveloped right-of-way shall be suitably graded and drained, and planted and maintained with mulch, groundcover, flowers, trees and/or shrubs.
- 4. Landscaping/Screening Buffer. No landscaping/screening buffer is required between adjacent uses with the exception of screening service entrances, loading areas and dumpster areas which shall be screened from adjacent residential uses.
- 5. Plant Material and Design. Xeric landscaping principles will be implemented. Vegetation must be suitable for the climate and soils of the Grand Valley. The Director may allow the use of any plant if sufficient information is provided to show suitability. Noxious weeds are not allowed. Size of plants at planting shall meet requirements of GJMC Section 21.06.040(b)(5).

D. Service Entrances, Loading and Dumpster Areas

- 1. Service entrances, loading areas and dumpster areas shall be oriented in the rear or side yard only so as to minimize the impact on the public view corridors, areas open for public enjoyment and areas of residential use.
- 2. Operation of loading areas shall not interfere with traffic circulation such as drive aisles, pedestrian areas and public streets unless outside of regular business hours.

3. Shared loading areas are encouraged among tenants of a building or with neighboring buildings.

E. Outdoor Storage and Display

- 1. Where allowed as accessory to a primary land use or structure, outdoor storage shall be located on a site where least visible from a public right-of-way or Riverfront Trail.
- 2. If allowed, outdoor storage areas shall be screened in accordance with GJMC Section 21.04.040(h). Acceptable screening consists of any combination of fences, walls, berms and landscaping that is approximately six feet in height and provides a permanent, opaque, year-round screening around the entire perimeter of the outdoor storage area. Plant materials are encouraged as screening. Fences shall only be made of materials referenced in the Fencing section below.
- 3. Display area for portable retail merchandise (items that can be taken inside at the close of business) is allowed, provided it meets the requirements of GJMC Section 21.04.040(h)(3).
- 4. Location of permanent outdoor display areas shall be established with site plan approval.

F. Fencing

- 1. All fencing shall be made of either wood, vinyl, wrought iron or masonry wall materials. No chain link or wire fencing of any kind is allowed with the following exceptions: a) All development within the Light Industrial/Commercial areas; and b) a wire grid other than chain link may be set within a wooden or masonry frame in all areas.
- 2. Fencing on an individual site for purposes of enclosing a site is strongly discouraged however, it may be allowed for specific reasons such as public safety, protection of equipment and materials or for liquor license compliance. Fencing may be used to enclose an outdoor space (e.g. dining/patio) and shall be no taller than 42 inches (3.5 feet). If feasible, provide an opening in these enclosures if adjacent to the Riverfront Trail.
- 3. The maximum height of any fence in the Light Industrial/Commercial areas of the Riverfront at Dos Rios is 8 feet. Maximum height of all other fencing in the development is 6 feet unless an outdoor space enclosure as above.
- 4. Fences shall be kept in good repair and condition at all times. Maintenance of fencing shall be the responsibility of the property owner on the site upon which the fencing is located.

G. Lighting

1. All new land uses, structures, building additions, parking areas or other outdoor areas within the Riverfront at Dos Rios development shall meet the following lighting standards.

- a. No outdoor lights shall be mounted more than 35 feet above the ground. Lighting located near buildings and adjacent to sidewalks shall not exceed 12 feet in height.
- b. All outdoor lights shall use full cutoff light fixtures except for pedestrian lighting under 3 feet in height (e.g. pathway lighting).
- c. Outdoor lighting for mixed use and industrial areas are encouraged to be used only during business hours. Light fixtures on timers and/or sensor-activated lights are encouraged to minimize overall lighting on a site and within the development.
- d. Architectural lighting shall not be used to draw attention to or advertise buildings or properties. Architectural lighting may be used to highlight specific architectural, artistic or pedestrian features with the intent of providing accent and interest or to help identify entryways.
- 2. A lighting plan shall be submitted for all parking lots that contain 30 spaces or more.
 - a. The lighting plan shall detail the location and specifications of all lighting to be provided on site. An ISO foot candle diagram shall also be provided to indicate the level and extent of proposed lighting.
 - b. Where nonresidential uses abut residential uses, the Director may require a lighting plan for lots that contain fewer than 30 parking spaces.
 - c. Lighting intensity shall meet the requirements of GJMC Section 21.06.080.

H. Signs

- 1. Flush wall signs, projecting signs and monument signs shall be the only sign types allowed within the Riverfront at Dos Rios except roof-mounted signs may be allowed within the Mixed Use/Outdoor Recreation areas.
- 2. Monument signs shall be located no closer than 2 feet from the front property line.
- 3. Total sign area shall not exceed 25 square feet per street frontage in the Mixed Use Areas 1, 2 and 3 all Parks and Recreation areas. The maximum size for any sign in these areas is 25 square feet. An additional sign of up to 25 square feet in size may be placed on the Riverfront Trail side of properties within Mixed Use Area 4.
- 4. Total sign area shall not exceed 100 square feet per street frontage in the Mixed Use Outdoor Recreation and Light Industrial/Commercial areas. The maximum size for any sign in these areas is 50 square feet.
- 5. In all land use areas, the sign allowance for one street frontage may be transferred to a side of a building that has no street frontage but cannot be transferred to another street frontage.


- 6. In all land use areas, monument signs shall not exceed 8 feet in height.
- 7. Sign lighting, if desired, must only illuminate the sign face and shall not produce glare. Individual letters used in the sign may be internally illuminated, but full backlit, cabinet signs are not allowed. In the Mixed Use area, signs are encouraged to only be lighted during business hours.
- 8. Off-premise advertising signs, digital signs, digital display signs, and electronic signs of any type are not permitted within Riverfront at Dos Rios.
- 9. All proposed signage should be depicted on the site plan and approved concurrent with the site plan.


2. ARCHITECTURAL STANDARDS

It is the intent of the following provisions that all structures shall be designed and constructed in a manner that provides an aesthetically pleasing appearance and be harmonious with the overall Riverfront at Dos Rios development.

- A. All buildings shall be designed to include at least four of the following elements to create the desired overall character of the development, increase visual interest and create continuity of mass and scale. Refer to examples A and B below.
 - 1. Variation of materials, texture or surface relief on exterior facades to break up large building forms and walls.
 - 2. Façade articulation/modulation such as recessed and projecting elements or defined, smaller bays.
 - 3. Roofline variation, vertically or horizontally, that adds visual interest such as overhang/eaves, multiple planes, raised cornice parapets over doors or bays and peaked roof forms.
 - 4. Wall recesses or projections that break up scale and massing.
 - 5. Defined entry: façade feature that emphasizes the primary building entrance through projecting or recessed forms, detail, color and/or materials.
 - 6. Window sizes and shapes which break up the façade and provide visual variety and a pedestrian character.
 - 7. Extension of building space to outdoor pedestrian space that is integrated with the overall building design.
 - 8. Other architectural details that provide visual interest such as:
 - use of accent colors
 - awnings or porticoes

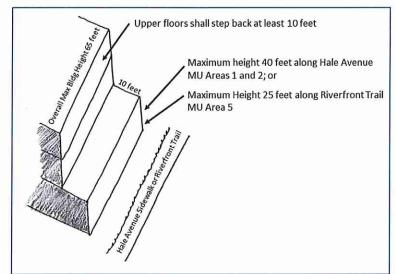
- other variations in materials, details, surface relief and texture.
- 9. Building(s) on the site utilize renewable energy sources or passive solar.

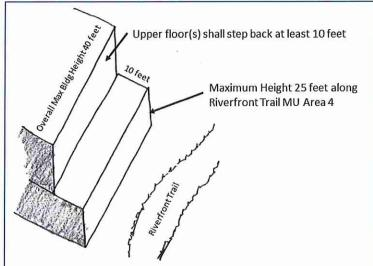




- B. Buildings along Hale Avenue in Mixed Use Areas 1 and 2 shall be set back a minimum of 10 feet from the right-of-way.
- C. Buildings and structures along the Riverfront Trail (Mixed Use/Outdoor Recreation and Mixed Use Areas 4 and 5) shall be set back a minimum of 10 feet from the property line.
- D. Scale and massing of buildings or portions of buildings along Hale Avenue and the Riverfront Trail shall be of pedestrian scale. Buildings in these area shall step down such that the façade facing Hale Avenue is no taller than 40 feet and no taller than 25 feet if facing the Riverfront Trail. Minimum depth of the step back shall be 10 feet.







- E. Exterior building materials shall be durable, well maintained and of a high quality.
- F. Colors, materials, finishes and building forms for all buildings shall be coordinated in a consistent and harmonious manner on all visible elevations, facades and sides of the building.
- G. All roof-mounted mechanical equipment, roof structures, and the like shall be shielded or screened from view from the public rights-of-way and the Riverfront Trail. Materials used for shielding or screening shall be harmonious with the materials and colors used in roof.
- H. For all commercial buildings or buildings that have commercial uses on the first floor, glass/transparent material shall be used at a building entrance or on exterior walls, where appropriate, to invite public interaction on a pedestrian level and provide enhanced natural lighting.
- I. Buildings in the Mixed Use areas, shall provide an entrance providing both ingress and egress, operable during normal business hours, on the street-facing facade. Additional entrances off another street, pedestrian area or internal parking area are permitted.
- J. Buildings in Mixed Use Area 4 that have frontage on both a public street and the Riverfront Trail, shall provide entrances on both facades.

Introduced for first reading on this 3rd day of April, 2019 and ordered published in pamphlet form.

PASSED and ADOPTED this 17th day of April, 2019 and ordered published in pamphlet form.

ATTEST:

President of City Council

City Clerk

EXHIBIT A

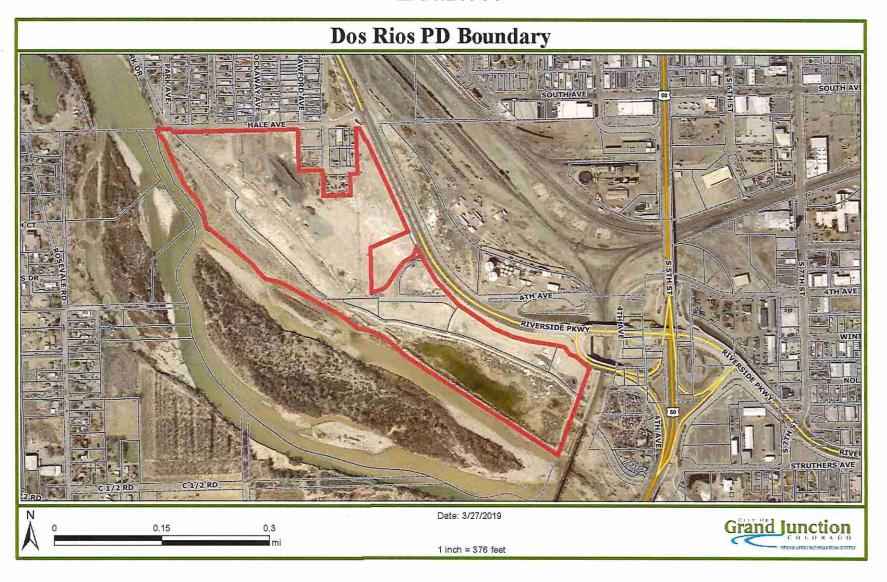
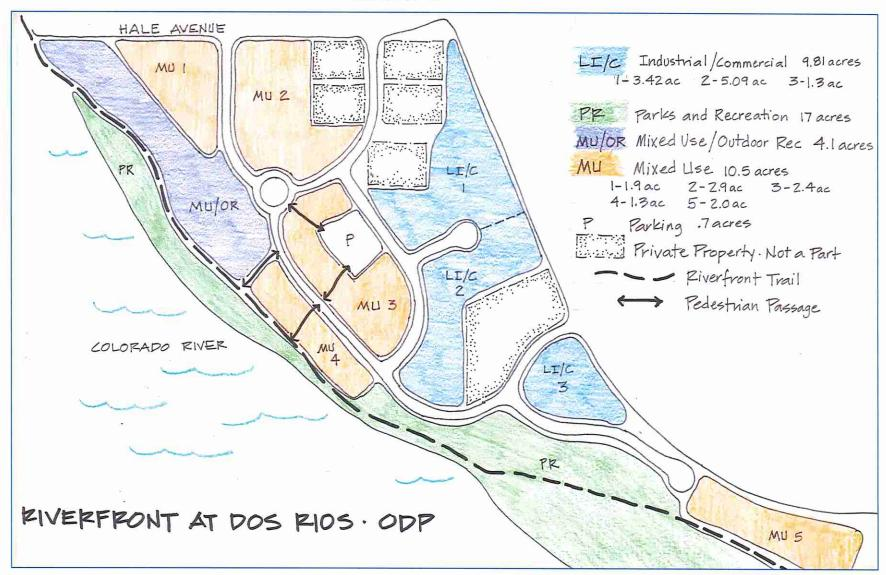


EXHIBIT B



I HEREBY CERTIFY THAT the foregoing Ordinance,

being Ordinance No. 4849 was introduced by the City Council of the

City of Grand Junction, Colorado at a regular meeting of said body

held on the 3rd day of April, 2019 and the same was published in The

Daily Sentinel, a newspaper published and in general circulation in

said City, in pamphlet form, at least ten days before its final passage.

I FURTHER CERTIFY THAT a Public Hearing was held on the

17th day of April, 2019, at which Ordinance No. 4849 was read,

considered, adopted and ordered published in pamphlet form by the

Grand Junction City Council.

IN WITNESS WHEREOF, I have hereunto set my hand and

affixed the official seal of said City this 19th day of April, 2019.

Justing Sandowaff
Duty City Clerk

Published: April 5, 2019

Published: April 19, 2019

Effective: May 19, 2019